## RAIL AND SITE IMPROVEMENTS PHASE 1

**FOR** 

# VERTEX RAILCAR CORPORATION 202 RALEIGH STREET WILMINGTON, NORTH CAROLINA 28412

## **AUGUST 2015**

#### NOTICE REQUIRED

ALL EXISTING UNDERGROUND UTILITIES SHALL BE PHYSICALLY LOCATED BY CONTRACTOR PRIOR TO THE BEGINNING OF ANY CONSTRUCTION IN THE VICINITY OF SAID UTILITIES.

CONTRACTORS SHALL NOTIFY OPERATORS WHO MAINTAIN UNDERGROUND UTILITY LINES IN THE AREA OF PROPOSED EXCAVATION AT LEAST TWO WORKING DAYS, BUT NOT MORE THAN TEN WORKING DAYS PRIOR TO ANY EXCAVATION OR DEMOLITION.

#### CONTACT "CAROLINA ONE CALL" AT 1-800-632-4949

CONTACT THESE UTILITIES:

CAPE FEAR PUBLIC UTILITIES AUTHORITY (WATER/SEWER)
PH: 1-910-799-6064

(INSPECTIONS) PH: 1-910-798-7175

PH: 1-910-341-0741

PROGRESS ENERGY PH: 1-800-452-2777

PIEDMONT NATURAL GAS EMERGENCY PH: 1-800-356-2593 LOCAL PH: 1-910-392-2931 TIME WARNER CABLE PH: 1-910-763-4638

EMERGENCY DIAL 911

POLICE - FIRE - RESCUE

#### NOTICE TO CONTRACTOR

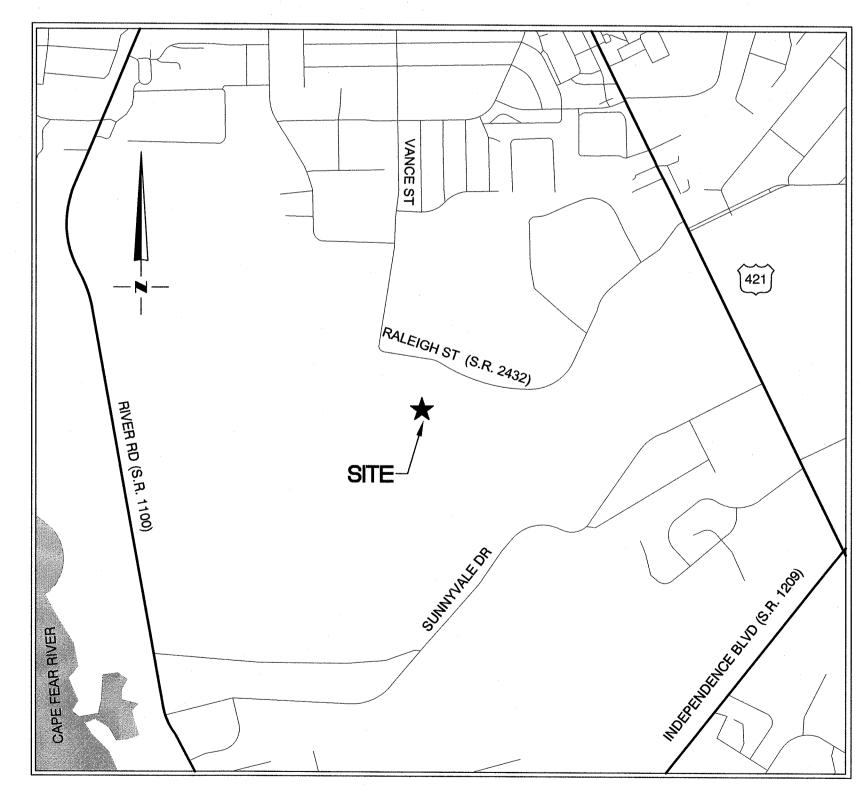
- 1) THE CONTRACTOR SHALL FIELD VERIFY THE ONSITE T.B.M. w/ EXISTING ELEVATIONS. THE CONTRACTOR SHALL IMMEDIATELY CONTACT W.K. DICKSON & CO., INC. @ 910.762.4200 IF ANY DISCREPANCIES ARE FOUND IN ELEVATIONS SHOWN.
- 2) PRIOR TO CONSTRUCTION, DIGGING, OR EXCAVATION THE CONTRACTOR IS RESPONSIBLE FOR LOCATING ALL UNDERGROUND UTILITIES (PUBLIC OR PRIVATE) THAT MAY EXIST AND CROSS THROUGH THE AREA(S) OF CONSTRUCTION, WHETHER INDICATED ON THE PLANS OR NOT. CALL "811" A MINIMUM OF 72 HOURS PRIOR TO DIGGING OR EXCAVATING. REPAIRS TO ANY UTILITY DAMAGED RESULTING FROM CONSTRUCTION ACTIVITIES SHALL BE THE RESPONSIBILITY OF THE CONTRACTOR





DESIGNER: DANIEL E. DAWSON, PE (910) 762.4200 DEDAWSON@WKDICKSON.COM

### 20150016.00.WL



	LOCATI	ON MAP	
1000	0	1000	2000
	SCALE:	1" = 1000'	




Approved Construction Plan

Name

Planning

Traffic

Fire



For each open utility cut of City streets, a \$325 permit shall be required from the City prior to occupancy and/or project acceptance.

SHEET NUMBER SHEET

SHEET TITLE C1.0 **COVER SHEET GENERAL NOTES** OVERALL SITE PLAN SITE LAYOUT PLAN SHEET 3 SITE EROSION CONTROL PLAN SHEET 4 SITE EROSION CONTROL PLAN SHEET 5 C5.0 OVERALL GRADING AND DRAINAGE PLAN SITE CRADING AND DRAINAGE PLAN SHEET 1 C5.2 SITE GRADING AND DRAINAGE PLAN - SHEET 2 C5.3 SITE GRADING AND DRAINAGE PLAN - SHEET 3 C5.4 SITE GRADING AND DRAINAGE PLAN - SHEET 4 C5.5 SITE GRADING AND DRAINAGE PLAN - SHEET 5 C6.0 RAIL TYPICAL SECTIONS RAIL PLAN AND PROFILE SHEET C7.4 STORMWATER MANAGEMENT DETAILS


**PWK**Community infrastructure consultants

909 MARKET STREET WILMINGTON, NC 28401 (t) (910) 762-4201 (f) (910) 762-4200

WWW.WKDICKSON.COM

NC LICENSE NO.F-0374





L AND SITE IMPROVEMENTS PHASE 1
FOR
VERTEX RAILCAR CORPORATION
202 RALEIGH STREET
AMINGTON, NORTH CAROLINA 28412
COVER SHEET

PROJ. MGR.: DLF
DESIGN BY: DED
DRAWN BY: TJC
PROJ. DATE: AUGUST 2015
DRAWING NUMBER:

C1.0

WKD PROJ. NO.: 20150016.00.WL

#### **GENERAL NOTES**

- PROPERTY BOUNDARY FOR AREA TAKEN FROM DEEDS AND MAPS OF RECORD.
- 2. TOPOGRAPHIC SURVEY BASED ON AERIAL SURVEY ENTITLED "SURVEY AND MAP REPORT FOR A TOPOGRAPHIC SURVEY OF VERTEX SITE, WILMINGTON, NC" COMPLETED BY CAROLINA RESOURCE MAPPING, INC. AND DATED MARCH 4, 2015.
- 3. FLOOD ZONE X (MINIMAL FLOOD RISK) ACCORDING TO FEMA PANEL MAPS 3720312500J AND 372311500K.
- ELEVATIONS BASED ON VERTICAL DATUM NAVD 88. HORIZONTAL DATUM NAD83/2011
- LOCATIONS OF UNDERGROUND UTILITIES IS BASED UPON LOCATION OF VISIBLE ABOVE GROUND IMPROVEMENTS, RECORD DRAWINGS AND SUE SURVEY COMPLETED BY ESP ASSOCIATES, P.A. ON APRIL 15, 2015.
- THE SOIL TYPES PER SOIL SURVEY OF NEW HANOVER COUNTY, NORTH CAROLINA BY THE US DEPARTMENT OF AGRICULTURE AND NATURAL RESOURCE CONSERVATION SERVICE ARE Be (BAYMEADE FINE SAND), Kr (KUREB SAND), Mu (MURVILLE FINE SAND), AND UR (URBAN LAND).
- 7. THERE ARE NO CONSERVATION RESOURCES OR ASSOCIATED SETBACKS ON THE SITE.
- 8. THE CONTRACTOR IS REQUIRED TO OBTAIN ANY/ALL PERMITS REQUIRED FOR CONSTRUCTION OF THESE PLANS.
- 9. ALL WORK IS TO BE IN ACCORDANCE WITH THE CITY OF WILMINGTON, NEW HANOVER COUNTY AND THE STATE OF NORTH CAROLINA.
- 10. THE CONTRACTOR IS TO ESTABLISH AND CHECK ALL HORIZONTAL AND VERTICAL CONTROLS TO BE USED WITH THE PROJECT. IN ADDITION, THE CONTRACTOR IS TO COMPUTE THE LAYOUT OF THE ENTIRE SITE PLAN IN ADVANCE OF BEGINNING ANY WORK ASSOCIATED WITH THE SUBJECT PLANS. CONTRACTOR SHALL EMPLOY A PROFESSIONAL SURVEYOR TO PERFORM SITE IMPROVEMENT STAKEOUT(S).
- 11. ANYTIME WORK IS PERFORMED OFF-SITE OR WITHIN AN EXISTING EASEMENT, THE CONTRACTOR IS TO NOTIFY THE HOLDER OF SAID EASEMENT AS TO THE NATURE OF PROPOSED WORK, AND TO FOLLOW ANY GUIDELINES OR STANDARDS WHICH ARE ASSOCIATED WITH OR REFERENCED IN THE RECORDED EASEMENT.
- 12. ALL WORK BY THE CONTRACTOR SHALL BE WARRANTED BY THE CONTRACTOR FOR A PERIOD OF ONE YEAR AFTER THE OWNER ACCEPTS THE WORK.
- 13. REASONABLE CARE HAS BEEN EXERCISED IN SHOWING THE LOCATION OF EXISTING UTILITIES ON THE PLANS. THE EXACT LOCATION OF ALL EXISTING UTILITIES IS NOT KNOWN IN ALL CASES. THE CONTRACTOR SHALL EXPLORE THE AREA AHEAD OF DITCHING OPERATIONS BY OBSERVATIONS, ELECTRONIC DEVICES, HAND DIGGING AND BY PERSONAL CONTACT WITH THE UTILITY COMPANIES. IN ORDER TO LOCATE EXISTING UTILITIES IN ADVANCE OF TRENCHING OPERATIONS SO AS TO ELIMINATE OR MINIMIZE DAMAGE TO EXISTING UTILITIES. THE CONTRACTOR SHALL BE RESPONSIBLE FOR ALL COSTS RESULTING FROM ANY DAMAGE TO THE EXISTING UTILITY LINES INCLUDING LOSS OF UTILITY REVENUES. CONTRACTOR SHALL ARRANGE FOR TEMPORARY SUPPORT OF EXISTING UTILITIES, SUCH AS POLES, CONDUITS, FIBER OPTIC CABLES, TELEPHONE CABLES, WATER LINES, ETC...
- 14. CONTRACTOR SHALL COMPLY WITH THE LATEST REVISIONS AND INTERPRETATIONS OF THE DEPARTMENT OF LABOR SAFETY AND HEALTH REGULATIONS FOR CONSTRUCTION PROMULGATED UNDER THE OCCUPATIONAL SAFETY AND
- 15. CONTRACTOR SHALL PLAN AND CONSTRUCT WORK SO AS TO CAUSE MINIMUM INCONVENIENCE TO THE OWNER AND THE PUBLIC. THE CONTRACTOR SHALL PROVIDE, ERECT AND MAINTAIN AT ALL TIMES DURING THE PROGRESS OR TEMPORARY SUSPENSION OF WORK, SUITABLE BARRIERS, FENCES, SIGNS OR OTHER ADEQUATE PROTECTION, INCLUDING FLAGMEN AND WATCHMEN AS NECESSARY TO INSURE THE SAFETY OF THE PUBLIC AS WELL AS THOSE ENGAGED IN THE CONSTRUCTION WORK. CONSTRUCTION SIGNING SHALL BE IN ACCORDANCE WITH THE LATEST EDITION OF "CONSTRUCTION AND MAINTENANCE OPERATIONS SUPPLEMENT TO THE MANUAL ON UNIFORM TRAFFIC CONTROL DEVICES" BY THE DOT.
- 16. CONTRACTOR SHALL CALL THE NORTH CAROLINA ONE-CALL CENTER AT 1 (800) 632-4949 AND ALLOW THE CENTER TO LOCATE EXISTING UTILITIES BEFORE DIGGING.
- 17. THERE ARE NO WETLAND IMPACTS ASSOCIATED WITH THIS PROJECT

#### **DEMOLITION AND CLEARING NOTES**

- PRIOR TO ANY CLEARING, GRADING OR CONSTRUCTION ACTIVITY, TREE PROTECTION FENCING SHALL BE INSTALLED AROUND PROTECTED TREES OR GROVES OF TREES. NO CONSTRUCTION WORKERS, TOOLS, MATERIALS, OR VEHICLES ARE PERMITTED WITHIN THE TREE PROTECTION FENCING
- ANY TREES AND/OR AREAS DESIGNATED TO BE PROTECTED MUST BE PROPERLY BARRICADED WITH FENCING AND PROTECTED THROUGHOUT CONSTRUCTION TO INSURE THAT NO CLEARING, GRADING OR STAGING OF MATERIALS WILL OCCUR IN THOSE AREAS.
- NO EQUIPMENT IS ALLOWED ON SITE UNTIL ALL TREE PROTECTION FENCING AND SILT FENCING IS INSTALLED AND APPROVED. PROTECTIVE FENCING IS TO BE MAINTAINED THROUGHOUT THE DURATION OF THE PROJECT, AND CONTRACTORS SHALL RECEIVE ADEQUATE INSTRUCTION ON TREE PROTECTION METHODS.
- ALL MATERIAL CLEARED OR DEMOLISHED BY THE CONTRACTOR IN ORDER TO CONSTRUCT THE WORK SHALL BECOME THE PROPERTY OF THE CONTRACTOR AND SHALL BE PROPERLY DISPOSED OF OFF-SITE.
- 5. CONTRACTOR TO COORDINATE WITH THE OWNER TO PROPERLY MAINTAIN OR RELOCATE EXISTING SERVICE CONNECTIONS WHEN NECESSARY
- CONTRACTOR IS TO WALK THE SITE AND BECOME FAMILIAR WITH THE SCOPE OF CLEARING AND DEMOLITION REQUIRED. ALL CLEARING AND DEMOLITION WORK REQUIRED TO CONSTRUCT NEW SITE IMPROVEMENTS WILL BE PERFORMED BY THE CONTRACTOR AND WILL BE UNCLASSIFIED EXCAVATION.
- DEMOLITION SHALL INCLUDE BUT IS NOT LIMITED TO THE EXCAVATION, HAULING AND OFFSITE DISPOSAL OF CONCRETE FOUNDATIONS, CONCRETE DITCHES, SLABS, AND STEPS; ABANDONED UTILITIES, BUILDINGS, RAIL, PAVEMENTS AND ALL MATERIALS CLEARED AND STRIPPED TO THE EXTENT NECESSARY AS DIRECTED BY THE SOILS ENGINEER FOR THE INSTALLATION OF THE NEW IMPROVEMENTS AND WITHIN THE LIMITS OF CLEARING AND GRADING AND AS SHOWN ON THESE PLANS.
- 8. THE CONTRACTOR SHALL PROTECT ALL ADJACENT PROPERTY, STRUCTURES AND UTILITIES ON THE PROPERTY NOT TO BE DEMOLISHED. DAMAGE TO PROPERTIES OF OTHERS DUE TO THE CONTRACTOR'S ACTIVITIES SHALL BE REPLACED IN KIND BY THE CONTRACTOR AT NO COST TO OWNER.
- 9. ELECTRIC, TELEPHONE, SANITARY SEWER, WATER AND STORM SEWER UTILITIES THAT SERVICE OFF-SITE PROPERTIES SHALL BE MAINTAINED DURING THE CONSTRUCTION PROCESS BY THE CONTRACTOR.
- 10. THE CONTRACTOR SHALL PRODUCE A PHOTOGRAPHIC RECORD (DIGITAL) OF DEVELOPMENT COMMENCING WITH A RECORD OF THE SITE AS IT APPEARS BEFORE DEMOLITION IS BEGUN. AFTERWARDS, A PHOTOGRAPHIC RECORD SHALL BE MAINTAINED WEEKLY DURING CONSTRUCTION AND ENDING WITH A PHOTOGRAPHIC RECORD OF THE DEVELOPMENT AS IT APPEARS AFTER DEMOLITION. THIS RECORD SHALL BE DELIVERED TO THE OWNER.
- 11. EXISTING PAVEMENT, CURB AND GUTTER, LIGHTS, SIDEWALK, UTILITIES, ETC. NOT INTENDED FOR DEMOLITION SHALL BE MAINTAINED, PROTECTED AND UNDISTURBED DURING DEMOLITION.
- 12. CONTRACTOR SHALL COORDINATE RELOCATION OF ALL EXISTING OVERHEAD AND UNDERGROUND UTILITIES INCLUDING CABLE, GAS, TELEPHONE AND ELECTRIC AND ANY OTHER UTILITIES THROUGH THE SITE WITH THE RESPECTIVE UTILITY COMPANIES.
- 13. PROVIDE SMOOTH SAW CUT OF EXISTING PAVEMENTS, CURBS AND GUTTERS AND SIDEWALKS TO BE DEMOLISHED.
- 14. ALL DEMOLITION WORK SHALL BE DONE IN STRICT ACCORDANCE WITH LOCAL, STATE AND FEDERAL REGULATIONS AS WELL AS OSHA REGULATIONS.

#### SITE NOTES

- 1. TRAFFIC CONTROL DEVICES INCLUDING SIGNS AND PAVEMENT MARKINGS IN AREAS OPEN TO PUBLIC TRAFFIC ARE TO MEET MUTCD (MANUAL ON UNIFORM TRAFFIC CONTROL DEVICES) STANDARDS.
- 2. ALL PAVEMENT MARKINGS IN PUBLIC RIGHTS-OF-WAY AND FOR DRIVEWAYS ARE TO BE THERMOPLASTIC AND MEET CITY AND/OR NCDOT STANDARDS.
- CALL TRAFFIC ENGINEERING AT 910-341-7888 FORTY-EIGHT (48) HOURS PRIOR TO ANY EXCAVATION IN THE RIGHT-OF-WAY.
- 4. TRAFFIC ENGINEERING MUST APPROVE OF PAVEMENT MARKING PRIOR TO ACTUAL STRIPING.
- 5. ALL PARKING STALL MARKINGS AND LANE ARROWS WITHIN THE PARKING AREAS SHALL BE WHITE. 6. ALL TRAFFIC CONTROL SIGNS AND MARKINGS OFF THE RIGHT-OF-WAY ARE TO BE MAINTAINED BY THE PROPERTY OWNER IN ACCORDANCE WITH MUTCD STANDARDS.

7. STOP SIGNS AND STREET SIGNS TO REMAIN IN PLACE DURING CONSTRUCTION.

- 8. TACTILE WARNING MATS WILL BE INSTALLED ON ALL WHEELCHAIR RAMPS.
- 9. ANY BROKEN OR MISSING SIDEWALK PANELS, DRIVEWAY PANELS AND CURBING IN THE CITY OF WILMINGTON RIGHT OF WAY WILL BE REPLACED.

#### 10. CONTACT TRAFFIC ENGINEERING AT 910-341-7888 TO DISCUSS STREET LIGHTING OPTIONS.

- 11. CONTRACTOR SHALL MAINTAIN ALL-WEATHER ACCESS FOR EMERGENCY VEHICLES AT ALL TIMES DURING
- 12. NO OBSTRUCTIONS ARE PERMITTED IN THE SPACE BETWEEN THIRTY (30) INCHES AND TEN (10) FEET ABOVE THE GROUND WITHIN THE TRIANGULAR SITE DISTANCE.
- 13. ALL CONSTRUCTION SHALL BE IN ACCORDANCE WITH PERMITS ISSUED AND ALL FEDERAL, STATE AND LOCAL CODES.
- 14. ANY DISCREPANCY IN THIS PLAN AND ACTUAL FIELD CONDITIONS SHALL BE REPORTED TO THE OWNER PRIOR TO START OF CONSTRUCTION. GENERAL CONTRACTOR SHALL BE RESPONSIBLE FOR VERIFICATION OF ALL SETBACKS, EASEMENTS AND DIMENSIONS SHOWN HEREON BEFORE BEGINNING CONSTRUCTION.
- 15. THE GENERAL CONTRACTOR SHALL CONTACT ALL OWNERS OF EASEMENTS, UTILITIES AND R.O.W.'S PUBLIC OR PRIVATE, PRIOR TO WORKING IN THESE AREAS.
- 16. CONTRACTOR SHALL MAINTAIN THE SITE IN A MANNER SO THAT WORKMEN AND PUBLIC SHALL BE PROTECTED FROM INJURY, AND ADJOINING PROPERTY PROTECTED FROM DAMAGE.
- 17. ACCESS TO UTILITIES, FIRE HYDRANTS, STREET LIGHTING, ETC., SHALL REMAIN UNDISTURBED, UNLESS COORDINATED WITH THE RESPECTIVE UTILITY.
- 18. DO NOT SCALE THESE DRAWINGS AS THEY ARE REPRODUCTIONS AND SUBJECT TO DISTORTION.
- 19. THE GENERAL CONTRACTOR SHALL REMOVE ALL DEBRIS FROM THE SITE UPON COMPLETION OF THE PROJECT AND AT LEAST ONCE A WEEK DURING CONSTRUCTION.
- 20. THE GENERAL CONTRACTOR SHALL KEEP THE AREA OUTSIDE THE "CONSTRUCTION LIMITS" BROOM CLEAN AT ALL TIMES.
- 21. ALL UTILITIES TO SERVICE BUILDING SHALL BE UNDERGROUND ON SITE.
- 22. ALL STREET SURFACES, DRIVEWAYS, CULVERTS, CURB AND GUTTERS, ROADSIDE DRAINAGE DITCHES AND OTHER STRUCTURES THAT ARE DISTURBED OR DAMAGED IN ANY MANNER AS A RESULT OF CONSTRUCTION SHALL BE REPLACED OR REPAIRED IN ACCORDANCE WITH THE SPECIFICATIONS.
- 23. CONTRACTOR SHALL MAINTAIN AN "AS-BUILT" SET OF DRAWINGS TO RECORD THE EXACT LOCATION OF ALL PIPING PRIOR TO CONCEALMENT. DRAWINGS SHALL BE GIVEN TO THE OWNER UPON COMPLETION OF THE PROJECT WITH A COPY OF THE TRANSMITTAL LETTER TO THE ENGINEER.
- 24. IF DEPARTURES FROM THE SPECIFICATIONS OR DRAWINGS ARE DEEMED NECESSARY BY THE CONTRACTOR. DETAILS OF SUCH DEPARTURES AND REASONS THEREOF SHALL BE GIVEN TO THE OWNER FOR REVIEW, NO DEPARTURES FROM THE CONTRACT DOCUMENTS SHALL BE MADE WITHOUT THE PERMISSION OF THE OWNER.
- 25. ALL DIMENSIONS AND RADII ARE TO OUTSIDE FACE OF BUILDING OR TO EDGE OF THE PAVEMENT UNLESS OTHERWISE NOTED.
- 26. THE CONTRACTOR SHALL OBTAIN AND PAY FOR ALL INSPECTIONS, CERTIFICATIONS, EQUIPMENT, ETC., THAT MAY BE REQUIRED.
- 27. THE ENGINEER AND/OR OWNER DISCLAIM ANY ROLE IN THE CONSTRUCTION MEANS AND METHODS ASSOCIATED WITH THE PROJECT AS SET FORTH IN THESE PLANS.
- 28. ALL WEATHER ACCESS ROAD MUST BE MAINTAINED AROUND CONSTRUCTION SITE AT ALL TIMES.

#### **UTILITY NOTES**

- 1. A UTILITY CUT PERMIT IS REQUIRED FOR EACH OPEN CUT OF A CITY STREET. CONTACT 341-5888 FOR PERMIT DETAILS.
- ALL UTILITIES TO SERVICE BUILDING SHALL BE INSTALLED UNDERGROUND, EXCEPT WHERE SUCH PLACEMENT IS PROHIBITED OR DEEMED IMPRACTICAL BY THE UTILITY PROVIDER. UNDERGROUND TERMINAL FACILITIES FOR STREET LIGHTING ALONG ALL PUBLIC STREETS ABUTTING THE SUBJECT SITE SHALL BE INSTALLED BY THE DEVELOPER.
- 3. WATER AND SEWER SERVICE SHALL MEET CAPE FEAR PUBLIC UTILITY AUTHORITY (CFPUA) DETAILS AND
- 4. PROJECT SHALL COMPLY WITH CFPUA CROSS CONNECTION CONTROL REQUIREMENTS. WATER METER(S) CANNOT BE RELEASED UNTIL ALL REQUIREMENTS ARE MET AND THE STATE HAS GIVEN THEIR FINAL APPROVAL. CALL 910-343-3910 FOR INFORMATION.
- 5. IF THE CONTRACTOR DESIRES CFPUA WATER FOR CONSTRUCTION, HE SHALL APPLY IN ADVANCE FOR THIS SERVICE AND MUST PROVIDE A REDUCED PRESSURE ZONE (RPZ) BACKFLOW PREVENTION DEVICE ON THE DEVELOPER'S SIDE OF THE WATER METER BOX.

- 6. ANY IRRIGATION SYSTEM SUPPLIED BY CFPUA WATER SHALL COMPLY WITH THE CFPUA CROSS CONNECTION CONTROL REGULATIONS. CALL 910-343-3910 FOR INFORMATION.
- 7. ANY IRRIGATION SYSTEM SHALL BE EQUIPPED WITH A RAIN AND FREEZER SENSOR.
- 8. ANY BACKFLOW PREVENTION DEVICES REQUIRED BY THE CFPUA WILL NEED TO BE ON THE LIST OF APPROVED DEVICES BY USCFCCCHR OR ASSE.
- 9. CONTRACTOR TO FIELD VERIFY EXISTING WATER AND SEWER SERVICE LOCATIONS, SIZES AND MATERIALS PRIOR TO CONSTRUCTION. ENGINEER TO BE NOTIFIED OF ANY CONFLICTS.
- 10. UNDERGROUND FIRE LINE(S) MUST BE PERMITTED AND INSPECTED BY THE WILMINGTON FIRE DEPARTMENT FROM THE PUBLIC RIGHT-OF-WAY TO THE BUILDING. CONTACT THE WILMINGTON FIRE DEPARTMENT DIVISION OF FIRE AND LIFE SAFETY AT 910-341-0696.
- 11. THE GENERAL CONTRACTOR SHALL CONFIRM ALL NEW UTILITY TAP LOCATIONS WITH THE UTILITY
- 12. UNDERGROUND CONDUITS SHALL BE PLACED IN GRASS OR LANDSCAPE AREAS WHENEVER POSSIBLE THE LOCATION OF THE CONDUIT SHALL BE DETERMINED BY THE CONTRACTOR IN THE FIELD. PVC SCH. 40 SLEEVES SHALL BE INSTALLED FOR ALL CONDUIT CROSSINGS UNDER PAVED AREAS.
- 13. ALL WATER LINES SHALL HAVE FINAL COVER DEPTH OF 3'-0".
- 14. ALL SEWER LINES SHALL HAVE A FINAL COVER DEPTH OF 3'-0".
- 15. CONTRACTORS SHALL NOTIFY OPERATORS WHO MAINTAIN UNDERGROUND UTILITY LINES IN THE AREA OF PROPOSED CONSTRUCTION AT LEAST TWO WORKING DAYS, BUT NOT MORE THAN TEN WORKING DAYS PRIOR TO ANY EXCAVATION OR DEMOLITION.
- 16. CONTRACTOR TO LOCATE EXISTING UNDERGROUND UTILITIES AT WATERLINE CROSSINGS AND USE FITTINGS AND BENDS AS NECESSARY TO AVOID CONFLICTS.
- 17. CONTRACTOR TO SUPPORT AND/OR BRACE EXISTING UNDERGROUND UTILITIES AS NECESSARY TO CONSTRUCT PROPOSED UTILITY CONNECTIONS.
- 18. NEW HYDRANTS MUST BE BROUGHT INTO SERVICE PRIOR TO COMBUSTIBLE MATERIALS BEING DELIVERED TO THE JOB SITE.


#### DRAINAGE NOTES

- 1. ALL STORM SEWERS SHALL BE CONSTRUCTED IN ACCORDANCE WITH CITY OF WILMINGTON & NCDOT SPECIFICATIONS AS SPECIFIED ON THE DRAWINGS AND IN THE PROJECT SPECIFICATIONS.
- 2. BEDDING FOR ALL STORM SEWER PIPES SHALL BE AS SPECIFIED IN THE DETAILS AND SPECIFICATIONS UNLESS OTHERWISE SHOWN ON THE DRAWINGS.
- 3. ALL STORM SEWER PIPES SHOWN AS RCP ON THE PLANS SHALL BE REINFORCED CONCRETE PIPE CONFORMING TO ASTM C-76, UNLESS INDICATED OTHERWISE ON PLANS.




909 MARKET STREET WILMINGTON, NC 28401 (t) (910) 762-4201 (f) (910) 762-4200

WWW.WKDICKSON.COM NC LICENSE NO.F-0374



PROFESSIONAL SEAL



Approved Construction Plan

Public Services 

Engineering Division APPROVED STORMWATER MANAGEMENT PLAN

Permit # Sianed


> For each open utility cut of City streets, a \$325 shall be required from City prior to occupancy and/or project

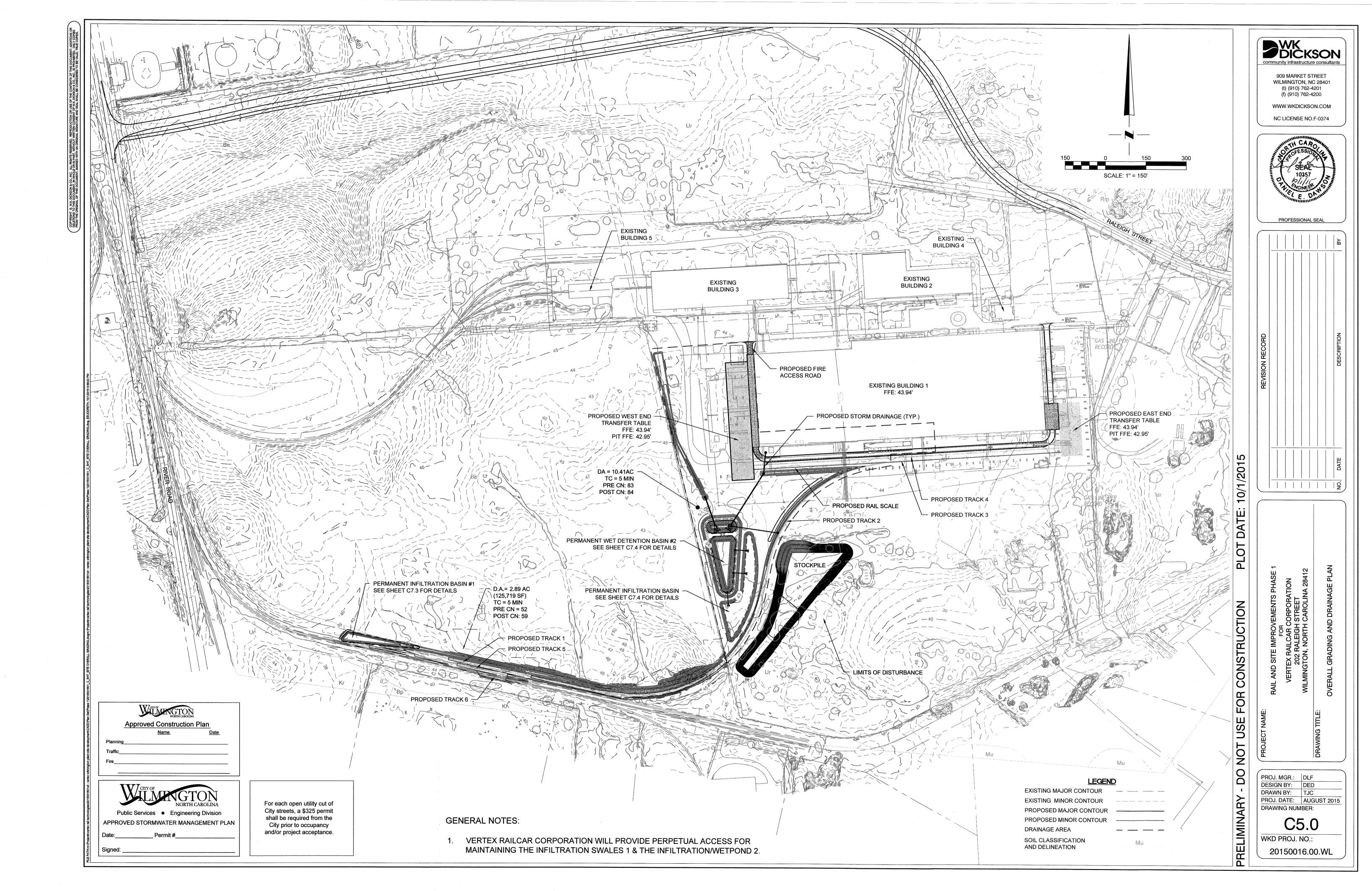
> > acceptance.

တ

PROJ. MGR.: DLF DESIGN BY: DED DRAWN BY: PROJ. DATE: AUGUST 2015 DRAWING NUMBER:

WKD PROJ. NO.: 20150016.00.WL





**DWK**DICKSON



REVISION RECORD					DESCRIPTION
					DATE

909 MARKET STREET WILMINGTON, NC 28401 (t) (910) 762-4201 (f) (910) 762-4200

WWW.WKDICKSON.COM

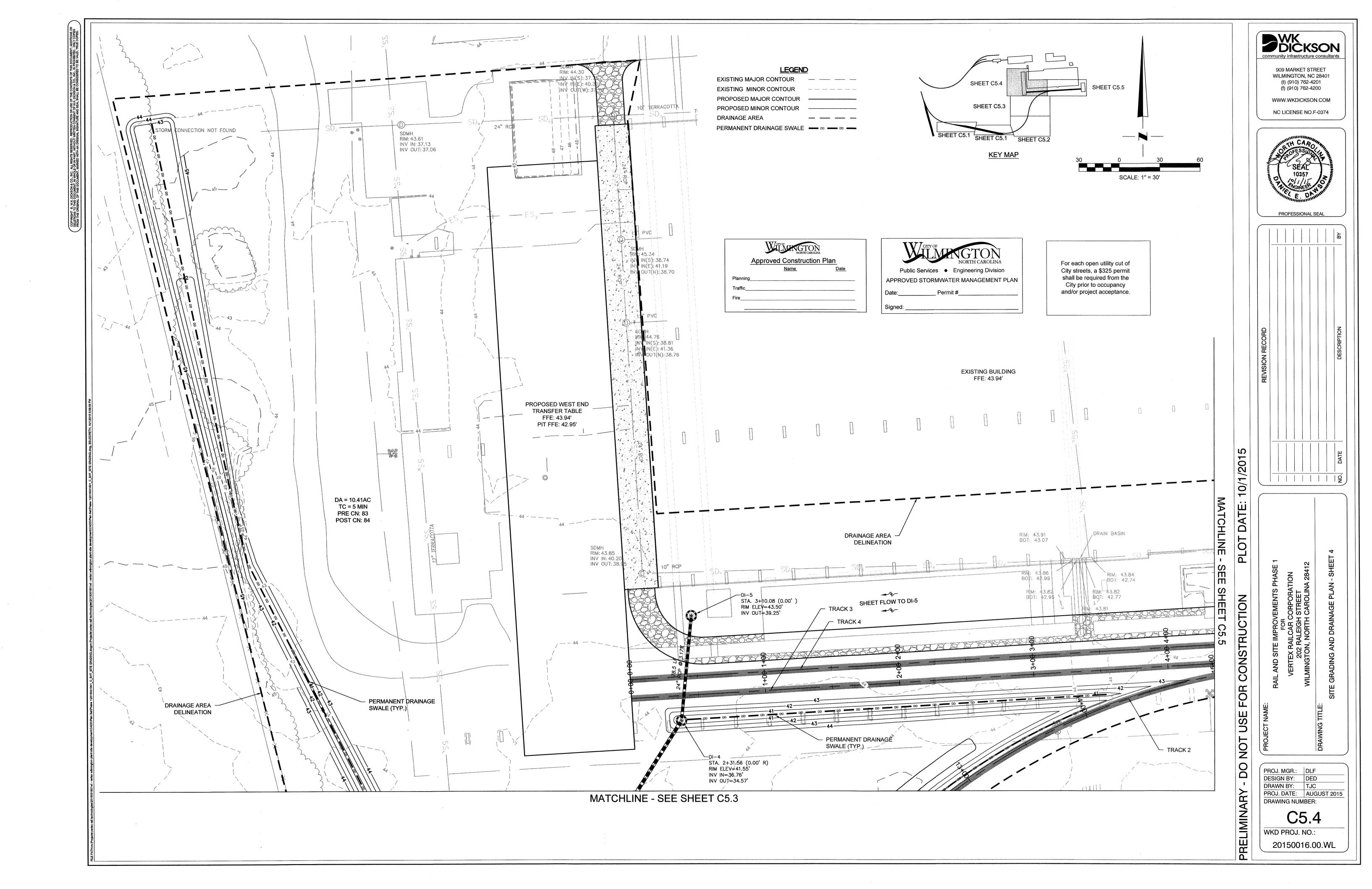
NC LICENSE NO.F-0374

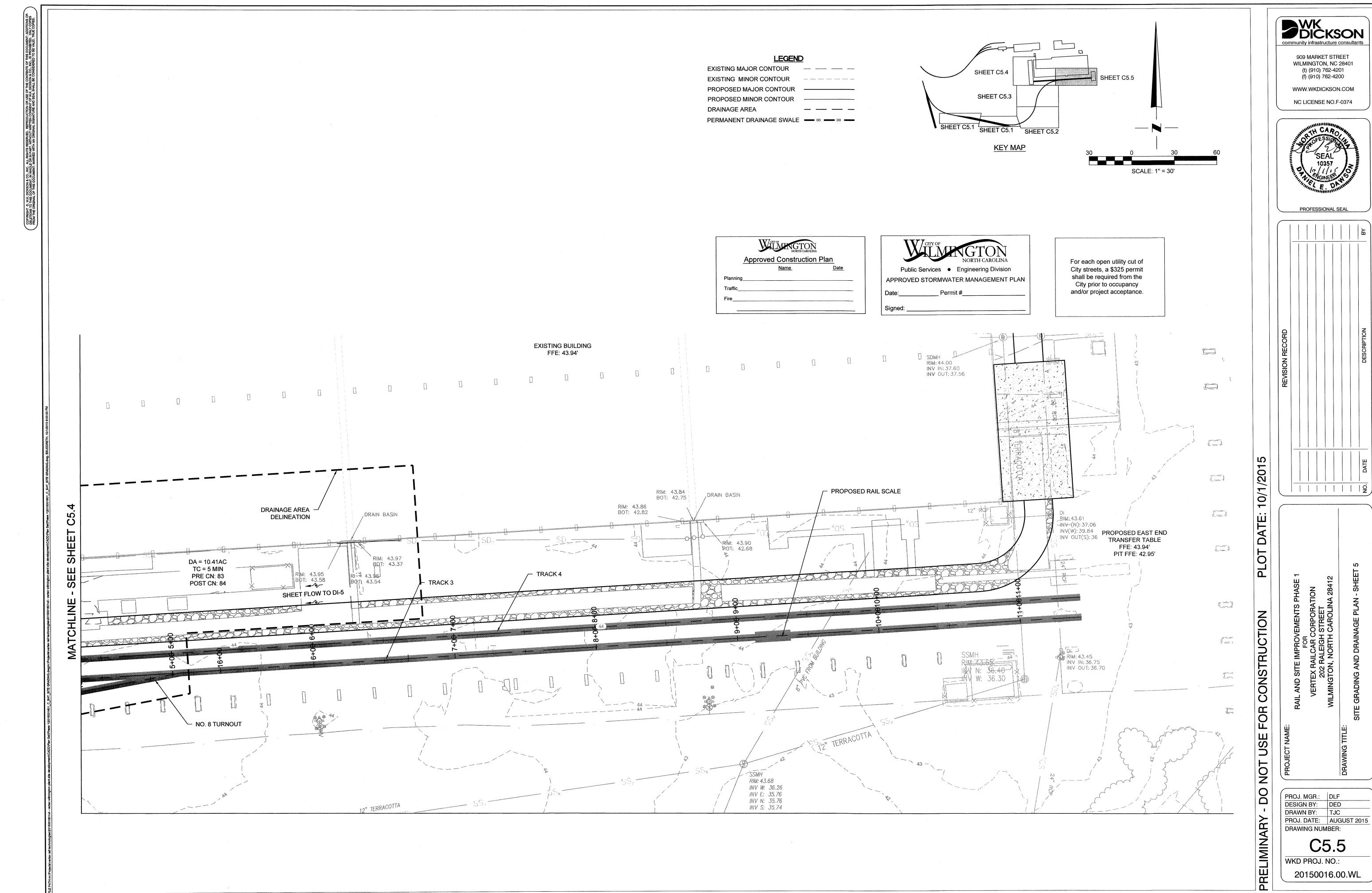


PROJ. MGR.: DLF DESIGN BY: DED DRAWN BY: TJC

PROJ. DATE: AUGUST 2015 DRAWING NUMBER:

WKD PROJ. NO.: 20150016.00.WL

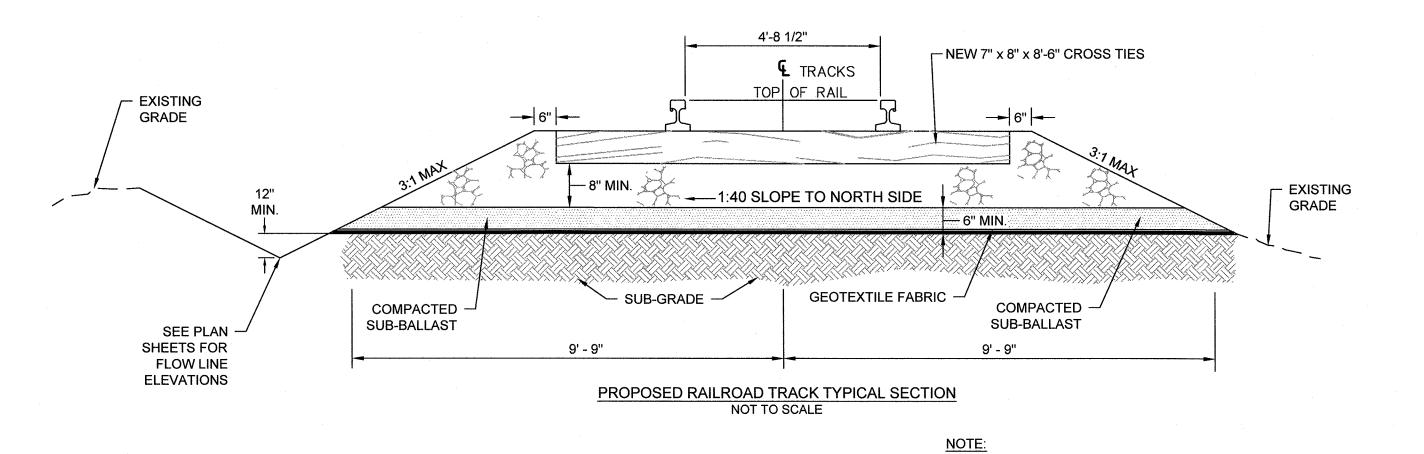




			Β¥
			NOIL
			DESCRIPTION

WILMINGTON NORTH CAROLINA
Public Services   Engineering Division
PPROVED STORMWATER MANAGEMENT PLAN

For each open utility cut of City streets, a \$325 permit shall be required from the City prior to occupancy and/or project acceptance.





1. RAIL TO BE 140# RE.

909 MARKET STREET WILMINGTON, NC 28401 (t) (910) 762-4201 (f) (910) 762-4200

WWW.WKDICKSON.COM

NC LICENSE NO.F-0374





PLOT DATE:

PROJ. MGR.: DLF
DESIGN BY: DED
DRAWN BY: TJC
PROJ. DATE: AUGUST 2015
DRAWING NUMBER:

C6.0

WKD PROJ. NO.: 20150016.00.WL

